

Revolutionary heading sensor **SATELLITE COMPASS** Model SC-110

FURUNO


081





www.furuno.com

Furuno's high-grade satellite compass provides superior heading accuracy for AIS, ECDIS, Radar and more



Compass Rose Mode

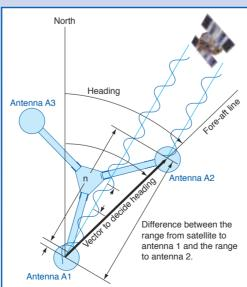
- Provides highly accurate heading data for autopilot, radar, AIS, Sonar and plotting systems
- IMO MSC.116(73) type approved as a verified THD (Transmitting Heading Device) with high accurate 0.3° RMS
- Rapid 45°/s follow-up rate greatly exceeds IMO High Speed Craft requirements 20°/s
- High accurate GPS, WAAS Data SOG, COG, ROT, and L/L
- High Contrast 4.5" Silver Bright LCD

Principle

With the SC-110, a ship's heading is determined by decoding the phase data in the GPS carrier frequency. In principle, a pair of antennas A1(ref) and A2(fore),

each connected with an associated GPS engine and processor, are installed along the ship's fore-aft line. The GPS systems at A1 and A2 calculate the range and azimuth to the satellite.

The difference in range between A1 and A2 is + n where is 19 cm and n* is automatically found during the initialization stage. A fraction of a carrier wavelength, , is processed by Furuno's advanced kinematic technology in geographical survey, thus determining a vector (range and orientation) A1 to A2, i.e., heading of ship relative to north.



- Precision Pitch/Roll Data in Analog and Digital formats for vessel stabilizers, sonar, etc.
- Multiple High Speed Heading Data Output in IEC 61162-1/2 (NMEA0183/HS)
- 100% free of yearly or regular maintenance – No Recurring Costs
- Unique Tri-Antenna System improves system accuracy and reduces the effects of yaw, pitch and roll

In reality, a third antenna is added to reduce the influence of pitch, roll and yaw, and five satellites are used to process 3D data (by 3rd sat), to reduce clock-

derived error (by 4th sat), and to calculate n in the initial stage (by 5th sat).

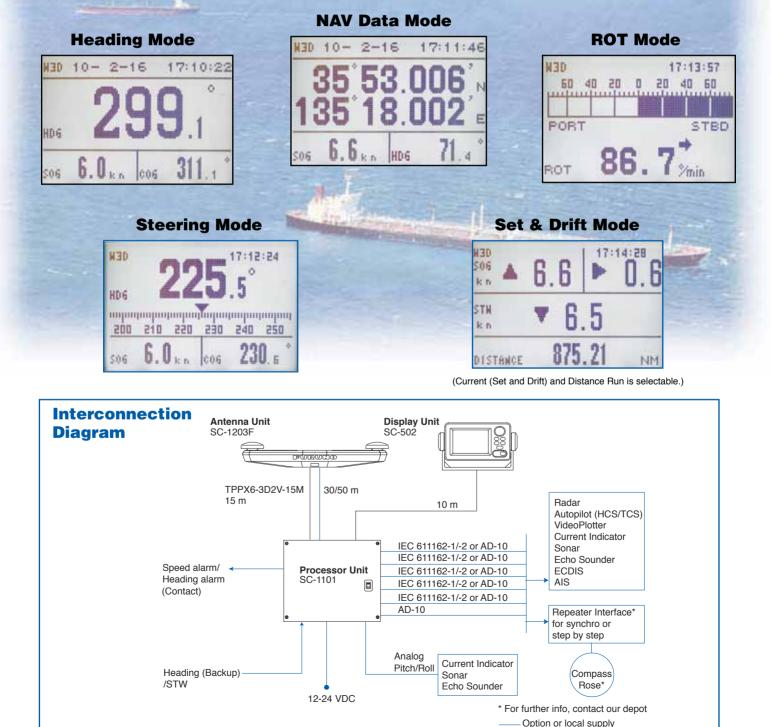
If GPS signal is blocked by a tall building or the vessel is under a bridge, the 3-axis vibrating-gyro rate sensors in the processor unit take the place of the satellite until all five satellites are in view. The rate sensors also contribute to regulating the heading data against pitch, roll and yaw together with the third antenna (A3 in the illustration).

*Ambiguity "n" is resolved by LAMBDA algorithm developed by Prof. Teussen, Delft University of Technology, The Netherlands. The SC-110 is an enhanced satellite compass that uses Furuno's advanced GPS technology. This satellite compass can be used for a wide range of applications that require a heading signal, such as Radar/ARPA, AIS, ECDIS, Scanning Sonar, Echo Sounders, Autopilots, etc. The SC-110 utilizes a GPS carrier frequency to determine heading and the performance is not affected by ship's speed, latitude, geomagnetism, etc. Settling time is nearly instantaneous and the follow-up performance is excellent, achieving 45°/s (SOLAS HSC Code requires 20°/s as a minimum).

The SC-110 delivers GPS positioning, SOG (Speed Over Ground), COG (Course Over Ground), and ROT (Rate of Turn). SOG is remarkably accurate through decoding the Doppler shift in the received satellite signals. The information can be output through up to 11 ports in IEC61162. The heading information is output in IEC61162-2 format at the high rate of 38.4 kbps to satisfy the high speed data-output required in special applications. Precision roll and pitch data is output in both analog and digital formats to external equipment. For sonar and echo sounders, the SC-110 offers stable echo pictures by compensating the transmitted/received beams even in rough seas. Thus, the SC-110 can also function as a highly accurate motion sensor.

The SC-110 has a unique Set and Drift mode. When connected with a water-tracking speed log, such as the DS-80, it calculates set and drift (tide direction and speed). The display helps a radar operator manually enter set and drift for accurate sea stabilization pictures.

The SC-110 consists of three GPS antennas on a solid precision support, a processor unit and a display unit. The tri-antenna system helps reduce the influence of vessels' motions more than dual-antenna systems. There are no mechanical parts such as gimbals or rotating meters, making the SC-110 free from regular costly maintenance experienced with other compasses.



SPECIFICATIONS OF SC-110

1. Accuracy

 (IMO THD MSC.116(73) static accuracy: ±1.0° x secant Lat.) GPS: 10 m (95 %) DGPS: 5 m (95 %) Follow-up 45°/s rate-of-turn Settling time 4 min Interface Number of ports 10 ports * 5 ports in AD-10 or 10 ports in IEC 61162-1/-2 * can be utilized in menu selection
accuracy: ±1.0° x secant Lat.) GPS: 10 m (95 %) DGPS: 5 m (95 %) 2. Follow-up 45°/s rate-of-turn 3. Settling time 4 min 4. Interface Number of ports Number of ports 5 ports in AD-10 or 10 ports* 5 ports in IEC 61162-1/-2
GPS: 10 m (95 %) DGPS: 5 m (95 %) 2. Follow-up 45°/s rate-of-turn 3. Settling time 4 min 4. Interface Number of ports Number of ports 5 ports in AD-10 or 10 ports* 5 ports in IEC 61162-1/-2
2. Follow-up45°/s rate-of-turn3. Settling time4 min4. Interface Number of ports 10 ports*5 ports in AD-10 or 10 ports in IEC 61162-1/-2
2. Follow-up45°/s rate-of-turn3. Settling time4 min4. Interface Number of ports 10 ports*5 ports in AD-10 or 10 ports in IEC 61162-1/-2
3. Settling time 4 min 4. Interface 4 min Number of ports 5 ports in AD-10 or 10 ports* 5 ports in IEC 61162-1/-2
4. Interface Number of ports 10 ports* 5 ports in AD-10 or 10 ports in IEC 61162-1/-2
10 ports* 5 ports in AD-10 or 10 ports in IEC 61162-1/-2
10 ports in IEC 61162-1/-2
* can be utilized in many selection
1 port AD-10 only
Serial data sentence
25, 100, 200 ms, 1, 2 s data rate:
HDT, HDM(Heading), ROT(Rate of turn) ATT(Pitch and Roll)
1, 2 s data rate: VHW(Heading), VTG, VBW(SOG),
GGA, GLL, GNS(L/L), ZDA(UTC),
VDR (Set and Drift)
Log Output 1 port: 200/400 p/nm (closure)
Alarm Output 1 port: Alarm signal (closure signal)
Heading Input 1 port: Backup Heading
(AD-10/IEC 61162-1)
HDT, HDG, HDM, VBW, VHW, VLW
DGPS Input 1 port: RTCM SC-104 format
Analog data sentence
Output 1 port: Roll
1 port: Pitch
5. Receiver Type Twelve discrete channels.
C/A code, all-in-view
6. Receive Freq L1 (1575.42 MHz)
7. Display Unit Monochrome LCD, 4.5" diagonal
95 (W) x 60 (H)mm, 120 x 64 pixels
8. Display Mode Steering, Nav Data, Compass Rose,

Steering, Nav Data, Compass Rose, ROT, Heading and Set and Drift modes **POWER SUPPLY** 12-24 VDC, 15 W

ENVIRONMENTAL

IEC 60945 for EMC, Vibration, Temperature **EQUIPMENT LIST**

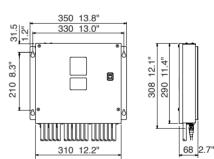
Standard

1. Display Unit* SC-502	1 unit
2. Antenna Unit* SC-1203F with 15 m cable	1 unit
3. Processor Unit* SC-1101	1 unit
(* Including Installation Materials and Spare Parts)	
Option	

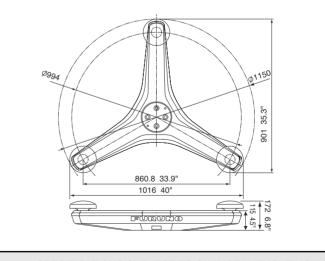
- 1. Antenna Cable 30 m CP20-01700, 50 m CP20-01710
- 2. Flush Mount Kit S type CP20-17, F type CP20-29

Display Unit 0.55 kg 1.2 lb 3.4 209 8.2['] 175 6.9' 3.1' 0.6 78 3.9" 4.9" 100 'n⊞⊡⊏ 25 4-ø6 32 1 3' 145 5.5" Flush Mount Kit F type 17 0.7" 68 2.7 61 2.4" 205 8.1 187 7.4" <u>4-ø5.5</u> 000 130 5.1 Cutout for flush mount 15 0.8 Flush Mount Kit S type 2 0.5 215 8.5" 8 8 2 <u>[</u>2 4-ø5 5 Cutout for flush mount

Processor Unit 4.2 kg 9.3 lb



Antenna Unit 6.8 kg 15.0 lb



SPECIFICATIONS SUBJECT TO CHANGE WITHOUT NOTICE All brand and product names are registered trademarks, trademarks or service marks of their respective holders

FURUNO ELECTRIC CO., LTD. Nishinomiya, Hyogo, Jap www.furuno.co.jp

FURUNO U.S.A., INC. Camas, Washington, U.S.A. www.furunousa.com FURUNO (UK) LIMITED

Havant, Hampshire, U.K. www.furuno.co.uk FURUNO FRANCE S.A.S. eaux-Mérignac, France Bord www.furuno.fr

FURUNO ESPAÑA S.A. Madrid, Spain www.furuno.e

FURUNO DANMARK AS Hvidovre, Denmark www.furuno.dk **FURUNO NORGE A/S** Ålesund, Norway www.furuno.no

FURUNO SVERIGE AB Västra Frölunda, Sw www.furuno.se

FURUNO FINLAND OY Espoo, Finlar www.furuno.fi FURUNO POLSKA Sp. Z o.o. Gdynia, Poland www.furuno.pl

FURUNO DEUTSCHLAND GmbH Rellingen, Germany www.furuno.de FURUNO EURUS LLC

St. Petersburg, Russian Federation www.furuno.com.ru FURUNO HELLAS S.A. Piraeus, Greece



1003-pdf