JLR-7500/JLR-7800 (D)GPS navigator



- the new (D)GPS navigator has the same look and feel as JRC's unified designed products

5.7-inch high visibility display
Great Circle and Rhumb line in the same route
Various display modes available
Advanced port configuration
LAN for route data transfer and interswitching

(D)GPS navigatorperformance features

Unique features

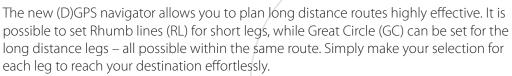
• The new JLR-7500/JLR-7800 (D)GPS navigator will locate your position accurately and gives you a wide range of possibilities – integrated with the latest technologies – that will enhance your operational performance.



3D highway

One of the new display modes is the 3D highway, which allows you to intuitively view the location of the next waypoint. This 3D guidance is particularly valuable to follow a real-time chain of waypoints along a planned route.


Smart route calculation





Display modes

All information is displayed on a highly visible 5.7-inch LCD display, featuring added sharpness and contrast compared to the previous version. Many display modes are readily available and selectable from the menu, such as navigation, CDI, highway, track plotting and service and information screens. The display has four dim modes, allowing adjusting at your own convenience.



Satellite integrity check

The newly developed sensors includes RAIM, which is to access the integrity of GPS signals. If multiple satellite signals are picked up, this system will check if the position fix is consistent with the computed position, assuring higher reliability than conventional methods.

(D)GPS navigator – your first wayp

(D)GPS navigator

- developed for maximum ease of use

Unified design

The new display design allows you to carry out all operations simply by using the unified keyboard layout. The keyboard is solid and responsive, which allows for precise operation.



The keys are also backlit, making it easy to operate in low-light settings on the bridge.

Simple operation

The compact design of the JLR-7500/JLR-7800 incorporates a new intuitive interface, providing enhanced ergonomics and user friendliness. The logic of the controls and excellent on-screen menus will greatly shorten most users' learning period.

Key in data

With the new (D)GPS navigator, entering data is just as simple as creating a (SMS) text message on your phone. The consistency in the keyboard layout allows entering waypoint data fast and in a natural way.

JRC StarNetwork™

JRC has been providing sales and support of products since 1915. Today, JRC offers comprehensive assistance through its organisation, in partnership with a worldwide StarNetwork™ of over 270 fully trained and qualified partners and agents, assisting you 24 hours a day, 7 days a week and 365 days a year.



oint to effective navigation

(D)GPS navigator– system flexibility

Port flexibility

The (D)GPS navigator integrates four configurable NMEA ports. This advanced feature will allow you to e.g. have one port configured with the latest NMEA standard, while another port is capable of running a previous version. In this way you can connect older equipment onboard. It also has one in and two contact outputs and LAN, which facilitates route data transfer and/or interswitching.

Easy installation

The display is very compact and can be mounted virtually anywhere, allowing for a flexible installation approach in confined spaces. The base of the sensor is designed for an easy installation, either on a pole or on an extension mast. The base also includes a slot allowing for easy cable management, significantly reducing installation time.



JLR-4341 (DGPS)

My memory

Up to 10,000 waypoints can be stored in the internal memory. All waypoints can be named and renamed up to sixteen characters. You can make 100 routes with 512 waypoints per route, which can be entered randomly, and there's room for 2000 points for the ship's track and up to 1000 for events and marks.

LAN advantage


Via a LAN connection, you can easily connect two displays. The second display is fully operable and auto synchronises with the main display, which is directly connected to (D)GPS sensor, allowing e.g. acknowledging alarm or adjusting waypoints/routes at a secondary location on the ship.

You can also set for a dual installation, having two (D)GPS sensors connected to two different displays to simply switch when necessary, assuring you always on.

Master/secondary



Interswitching



What's standard in the box?

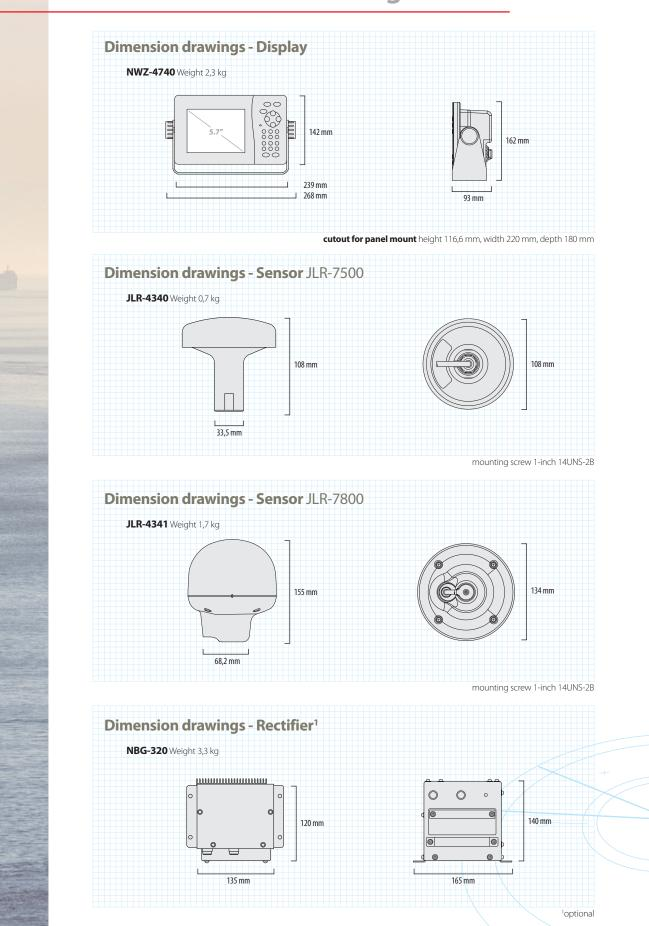
- 1. Display¹
- 2. (D)GPS sensor
- 3. Cables
- 4. Installation parts
- 5. Data connector
- 6. Spare parts
- 7. Manual
- ¹ including bracket

Which cables?

Power cable display Sensor to display Sensor to display Display to junction box 2 m 10 m (JLR-7500) 15 m (JLR-7800) 5m



(D)GPS navigator– dimensions and weights



(D)GPS navigator– specifications

Model		JLR-7500	JLR-7800	
IMO compliant		√	√	
General				
	Display	5.7-inch, white LED bac	klit, 320 by 240 pixels	
	Dimmer	4 stages (bright, middle, dark, off)		
	Power supply	10.8V to 31.2\	/ DC, <10 W	
	Serial data in/out	output: 4 ch (IEC61)	output: 4 ch (IEC61162-1), input: 1 ch	
	Contact signal in/out	output: 2 ch,		
	LAN	built-in 10/100 Mpbs		
	Data backup	display: flash ROM, sensor: SRAM with battery		
	Waypoint	10,000 points, event memory 1000 points, WPT name: 16 characters		
	Waypoint input	LAT/LON, bearing/range, event, TD		
	WPT/route data transfer	via LAN and RS-232C		
	Track/route	2000 points, 100 routes with 512 WPT per route		
	Plot scale	0.2, 0.5, 1.2, 5, 10, 20, 50, 100, 200, 300 NM		
	Plot interval	1 up to 60 min (1 sec) or 0.01 to 99.99 NM (0.01 NM)		
	Navigation calculation	select Great Circle and Rhumb line for each leg (total distance up to 99,999 nm)		
	Screen mode	LAT/LON, CDI (highway), trackplot, GPS sat. info, enter WPT/route planning, WPT info		
	Alarms	arrival, anchor, boundary, off-course, no position fix, speed, trip, 1) temperature, 1) depth, HDOP		
	Adjust magnetic variation	auto or manual		
	Geodetic system	46 systems		
	Units	NM/KTS, kM/kPH, mi/miPH, m, ft, fm, °C or °F		
	LORAN C/A convert	convert LAT/LON to TD of LORAN C/A		
GPS specs		33.113.12 11, 23.11 11		
	Receiver/sensor type	multichannel (12 ch), SBAS (1 ch)	multichannel (12 ch), SBAS (1 ch), DGPS integrated	
	Frequency	1575.42 MHz ±1 /	, , , , , , , , , , , , , , , , , , , ,	
	Satellite tracking	up to 12 satellites		
	SBAS	WAAS, MSAS, EGNOS		
	Accuracy	13 m (HDOP <4 SA off), 7 m (SBAS) 2dRMS	13 m (HDOP <4 SA off), 7 m (SBAS), 5 m (beacon) 2dRMS	
	Power supply	10.8V to 31.2V DC, <1.5 W	10.8V to 31.2V DC, <2.5 W	
NMEA		1001 1001121 20, 111011		
	Version	1.5, 2.1, 2.3		
	Bit rate	4800, 9600, 19200, 38400		
	Dictate	GGA, RMC, GLL, VTG, GSA, GSV, DTM, GBS, GRS, GST, ZDA, GNS, 2) MSS, ALR,		
	Output	3) VDR, 3) VHW, APB, BOD, BWC, BWR, RMB, XTE, ZTG, AAM, ALR, RTE, WPL, ACK		
	Input	HDT, THS, BDT, DPT, MTW, CUR, VBW, VHW, ACK, WPL, RTE ALR		
	Interval	1, 2, 3, 4, 5, 6, 7, 8, 9 sec and off		
Environm		1, 2, 3, 7, 3, 0, 1, 0	s, 5 sec and on	
111011011111	Operating temperature	perature sensor -25° to 55°C, display -15° to 55°C		
	Storage temperature	sensor -40° to 70°C, display -25° to 70°C		
	Operating humidity	0% to 93% non-condensing		
	Water resistance	sensor IEC60945 (ed.4), USCG CFR-46, display IP44		
Ontionali		sensor (ec.4), 03	oca Crk-40, dispiay ir44	
Optional i Rectifier	ICCIIIS	NDC :	320	
		NBG-320 DPU-414		
Printer (table mount) Connection box				
		CQD-10		
Data switching unit Junction box		NCZ-777		
		NQE-7700A CFQ-9000		
Extension cable (15 m) 1) Via external temp sensor/echo sounder 2) Only				

¹⁾ Via external temp sensor/echo sounder 2) Only JLR-7800 3) Via external speed log/current meter For further information please contact:

All specifications are subject to change without notification.



Japan Radio Co., Ltd.

JRC

Cessnalaan 40-42

1119 NL, Schiphol-Rijk, The Netherlands

T +31 20 6 580 750

+31 20 6 580 755

E sales@jrceurope.com

W www.jrceurope.com